

# LOWER MINNESOTA RIVER WATERSHED DISTRICT

## **Executive Summary for Action**

Lower Minnesota River Watershed District Board of Managers Meeting Wednesday, April 17, 2024

#### Agenda Item Item 7. A. – 2023 Annual Report

## Prepared By

Linda Loomis, Administrator

## Summary

Minnesota Statute 103D.351, requires that Managers prepare a yearly report of the financial conditions of the watershed district, the status of all projects, the business transacted by the watershed district, other matters affecting the interests of the watershed district, and a discussion of the managers' plans for the succeeding year. Young Environmental Consulting Group prepared the 2022 Annual Report and now has completed preparation of the 2023 Annual Report. The report is attached for the Board's review. There are still a few minor changes that may be made before distribution, but the report is essentially complete.

If the report is acceptable, the Board should approve and finalize the report and authorize distribution as required by Statute. The report will be posted on the LMRWD website.

Attachments 2023 LMRWD Annual Report

## **Recommended Action**

Motion to approve 2023 LMRWD Annual Report and authorize distribution and posting to LMRWD website









LOWER MINNESOTA RIVER WATERSHED DISTRICT

# GREETINGS

The Lower Minnesota River Watershed District (LMRWD) is an area in the south metro, which spans parts of Carver, Dakota, Hennepin, Ramsey, and Scott counties. Amidst growing communities, you can find rare and unique resources including trout streams, calcareous fens (calcium-rich wetlands), and river bluffs surrounding the focal point of the LMRWD: The Minnesota River. The LMRWD works to protect and improve these natural resources, while educating the public about their importance.

# 2023 HIGHLIGHTS





## **New Funding to Stabilize Area 3**

The LMRWD is leading a large-scale bank stabilization project along the Minnesota River in Eden Prairie, MN. The steep slopes along this area of the river are eroding quickly and action is needed to protect both the river and bluff properties. The LMRWD was awarded \$2.75 million in legislative funding to construct the project, which will be matched by District funds. Hennepin County also awarded a grant to advance this work. Learn more on page 9.



## Minnesota River Management

From flood protection to sediment removal, the Minnesota River is at the heart of our work. Did you know? The LMRWD works to remove and manage sediment from the Minnesota River. In 2023, the LMRWD began improvements to its dredge facility and continued communication with partners across Minnesota River basin to lower the sediment reaching the river.



## **Building Community Around Watershed Management**

The LMRWD has been strategically working internally and with partners to spread the mission. The LMRWD continued to build Board of Managers capacity, coordinate with local stakeholders on grants, and evaluate the efficiency of the local governmental unit permit program.

To protect valuable water and natural resources, the LMRWD needs continued support from our watershed community as well as upstream partners who can have a positive impact on the health of the Minnesota River. You can find ways to get involved with the LMRWD as a volunteer or through recreation on local waterways, trails, and parks. Learning more about the resources in your backyard is the first step to protecting and appreciating them.

## IN PARTNERSHIP, LINDA LOOMIS, ADMINISTRATOR

# **BOARD OF MANAGERS**

The Board of Managers oversees the direction of watershed management, bringing representation from each county within the LMRWD. The Citizen Advisory Committee is a voluntary advisory group appointed by the Board to engage citizens in community actions. The election of officers was held at the October Board of Managers meeting.



Jesse Hartmann President (Jan-Nov) Scott County Term Expired: 12/20/2023



Joseph Barisonzi President (Nov-Dec) Hennepin County Term Expires: 2/28/2027



Theresa Kuplic Vice President Dakota County Term Expires: 2/28/2024



Lauren Salvato Secretary Carver County Term Expires: 2/28/2026



Laura Amundson Treasurer Hennepin County Term Expires: 2/28/2024

## Thank you, Manager Hartmann!

At the end of 2023, the LMRWD said goodbye to Manager Jesse Hartmann, who retired from his long-time service to the Board. Throughout his nearly eight years on the Board, Jesse successfully held several roles, including Vice President (2016-2018), President (2018-2023), and Manager (2023). He provided leadership for watershed management at a critical time for the LMRWD. Learn more about his work on <u>our website</u>.





The Board of Manager meets on the third Wednesday of every month at the Carvery County Government Center. The public is welcome to attend meetings. Learn more at: https://lowermnriverwd.org/meetings

## **CITIZEN ADVISORY COMMITTEE (CAC)**

The Citizen Advisory Committee is a voluntary advisory group appointed by the Board to engage citizens in community actions. In 2023, the CAC grew to six members who engage in learning activities and volunteer at community events such as farmer's markets to spread the mission of the LMRWD.



Left to Right: Judy Berglund (President), Greg Genz (Secretary), Thomas Hartle, Kevin Kedrowski (Vice President), Lee Peterson, Patty Thomsen

## **TECHNICAL ADVISORY COMMITTEE (TAC)**

Partner Organization		Partner Organization	
SWCDs		Park District	
Carver Soil and Water	View Website	Three Rivers Park District	View Websit
Conservation District			
Dakota Soil and Water	View Website	Tribal Government	
Conservation District		Shakopee Mdewankanton	
Scott Soil and Water	View Website	Sioux Community	View Websit
Conservation District			
Counties		State Agencies	
	View Website	Metropolitan Airports	
Carver County		Commission (MAC)	View Websit
Dakota County	View Website	Minnesota Board of Water	
Hennepin County	View Website	and Soil Resources	
Scott County	View Website	(BWSR)	View Websit
		Metropolitan Council	
Cities		Environmental Services	View Websit
City of Bloomington	View Website	Minnesota Department of	
City of Burnsville	View Website	Natural Resources     (MnDNR)	View Websit
City of Carver	View Website	Minnesota Department of	
City of Chanhassen	View Website	Transportation (MnDOT)	View Websit
City of Chaska	View Website	Minnesota Pollution	
City of Eagan	View Website	Control Agency (MPCA)	View Websit
City of Eden Prairie	View Website		
City of Lilydale	View Website	Federal Agencies	
City of Mendota	View Website	US Army Corps of	View Websit
City of Mendota Heights	View Website	Engineers	Minue Market
City of Savage	View Website	US Fish & Wildlife Services	View Websit
City of Shakopee	View Website		



The Technical Advisory Committee (TAC) supports the LMRWD in specific areas of expertise across jurisdictional boundaries. Engineers and water resource coordinators from each organization are typically appointed to participate in the LMRWD TAC during their tenure.

## STAFF AND CONSULTANTS



## **B. CONTACT PERSON**

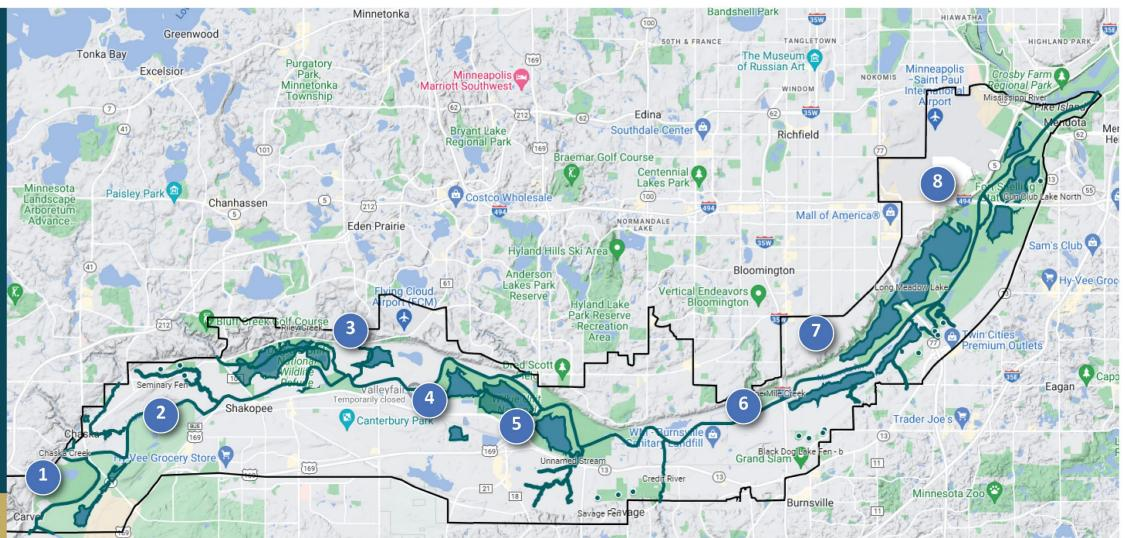


Linda Loomis, Administrator Naiad Consulting, LLC 112 5th Street East, Suite 102 Chaska, MN 55318 763.568.9522 naiadconsulting@gmail.com

## C. PREVIOUS YEAR WORK PLAN SUMMARY LMRWD AND PARTNER PROJECTS

In 2023, the LMRWD led a variety of projects throughout the watershed to provide ongoing flood control, stream and riverbank repairs, channel maintenance to ensure navigation on the Minnesota River, and protection for unique resources. The LMRWD also worked to address emerging threats such as chloride pollution.

The LMRWD was awarded \$2.75 million in state funding to construct bank stabilization solutions at Area 3 in Eden Prairie. Because the site is posing an immediate threat to river water quality and protection of bluffs, the LMRWD worked to obtain funding and finalize construction plans.



# **PROJECTS**



Spring Creek Site Stabilization

Fen Stewardship Plans



Area 3 Minnesota Riverbank and Bluff Stabilization Project



Vernon Avenue Dredge Material Management Site



Nine-Foot Channel Maintenance



Floodplain Modeling Project



Gully Inventory and Condition Assessment -Phase 3

Hennepin County Chloride Project Learn more about the projects starting on page 7.



## **Spring Creek Site Stabilization**

The LMRWD began investigating erosion along Spring Creek in 2022 after residents reached out regarding impacts to private property. The project studied three sites along the creek in Carver, MN. In 2023, two of the sites were advanced for bank stabilization practices, which were designed to the 60% level. A wetland delineation has been submitted to USACE. These improvements are scheduled to be constructed in the winter of 2024-25.

The third site was studied further but determined that a project was not needed because of low erosion potential. The LMRWD will continue to work on providing a steep slopes management plan for the homeowner of this site.



Did you know? The Minneapolis-Saint Paul International Airport is within the LMRWD. The watershed district regularly partners with the Metropolitan Airport Commission to manage water at the airport. In 2023, the MAC adjusted its boundaries to better align with the hydrological zones.

## Water Resources Restoration Fund



The LMRWD uses a Water Resources Restoration Fund to partner with neighboring cities to and support projects with goals and objectives and objectives that are in alignment.

The fund has been used for the City of Carver's Levee Improvements, Lewis Street Improvements in the City of Shakopee, and Seminary Fen Ravine C-2 in Chaska. These partnerships are critical to maximizing resources to make a larger impact on solutions. Thank you to our project partners in 2023!



## **Fen Management Plans**

Calcareous fens are wetlands fed by groundwater that are home to rare calcium-rich plants. They are a unique resource within LMRWD.

To continuously manage and protect this rare resource, the LMRWD has led an ongoing partnership with the Minnesota Department of Natural Resources (MnDNR) and the Metropolitan Council to develop management plans to protect, preserve, and possibly restore calcareous fens within LMRWD.

Fen management plans have been developed for:


- Gun Club Lake Fen
- Nicols Meadow Fen
- Savage Fen
- Seminary Fen

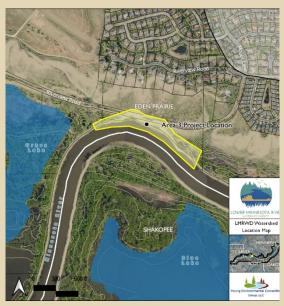
Since the "Fens Sustainability Gaps Analysis for Carver, Dakota, and Scott Counties, Minnesota" report was published in 2020, additional findings on fen hydrogeology were produced and added to the drafted management plans. The management plans prescribe ongoing assessments and strategies to ensure these unique wetlands are protected from potential impacts including land use and climate change. The plans document the unique interaction of groundwater and its recharge rate to feed the fens.

The plans were finalized at the end of 2023 and presented to the LMRWD Board of Managers for adoption. Through careful stewardship, these spaces can be preserved for generations to come.



As a sensitive resource, it is better for the public to interact with the fens in a limited way. Some protected sites can be viewed from trails, but it is best to avoid walking through fens and potentially disrupting flora and fauna. Volunteers are often needed to remove invasive species, like buckthorn, and these events are led by a seasoned guide. Follow the LMRWD on social media to learn more about volunteer opportunities as they are scheduled.





## Area 3 Minnesota Riverbank and Bluff Stabilization Project

The LMRWD is home to many areas with steep slopes along the Minnesota River. Within Area 3 in the City of Eden Prairie, there is large-scale erosion happening at the intersection of a sharp bend in the Minnesota River and very steep riverbank slopes.

Sections of the slope are estimated to experience a rate of erosion at 3 feet per year, contributing to the excessive erosion and sediment concerns of the Minnesota River. In 2021, after 10 years of collecting monitoring data, the LMRWD and partners, moved forward with a design to stabilize the riverbank and prevent future erosion of the bluff toe and further sediment and nutrient loading to the river. During project development, the team discovered that a local stormwater pond had direct impacts to the stability of Area 3.

The technical team completed a cultural resource and threatened and endangered species reviews and a wetland delineation. A Natural Heritage review by the MnDNR and land acquisition processes are still underway. Final engineering is to be completed by June 2024 with construction scheduled March through December of 2024.

This capital improvement project continues to progress, with 60% plans developed in 2023. Funding was secured for the approximately \$5.5 million dollar project from the Minnesota State Legislature and Hennepin County. Completing this key project will address the immediate need to stabilize steep slopes, providing protection for both the river water quality and property along the bluffs.

In 2023, the LMRWD continued to collaborate with the Lower Minnesota River East One Watershed, One Plan process, finding areas of opportunity for overlapping resource management and protection. Staff attended meetings for plan development and the Board of Managers provided comments focused on the health of the Minnesota River.




#### Vernon Avenue Dredge Material Management Site

LMRWD is responsible for disposing of material dredged from the Minnesota River by USACE. This dredge disposal site is located at River Mile Post 14.2 (RMP 14.2) in Savage, MN, and accessed by Vernon Avenue. Field assessments showed Vernon Avenue was in disrepair and required maintenance.

The LMRWD led an important project to improve Vernon Avenue, ensuring safe and effective access to the dredge management site. Plans to rehabilitate the road and a nearby culvert were completed and the project is on track to be bid for construction in 2024. The project involved coordination with the Union Pacific Railroad to allow access and work within the railroad right-of-way.



Did you know? The LMRWD is unlike other state water management organizations. It was formed in 1960 to provide local participation to the USACE in the construction and maintenance of a nine-foot navigation channel in the Minnesota River. Because of this partnership, more than two million tons of goods are transported between ports on the Minnesota River to ports along the Mississippi River and the Gulf of Mexico.



## **Nine-Foot Channel Maintenance**

The LMRWD continues to work with the USACE on maintenance of the navigation channel by following the USACE Dredged Material Management Plan for reaches of the Minnesota River upstream of the I-35W Bridge.

The LMRWD also works with local industry to temporarily store material dredged from private barge slips. The dredge site is an important component of successfully maintaining the channel of the Minnesota River, making it a working river that is key to local and national industry.



## **Floodplain Modeling Project**

The existing floodplain model was developed by state agencies and the LMRWD in 2002. Since this time, there has been a significant change in the water surface elevation and the LMRWD leadership questioned the model's effectiveness as a decision-making tool and its use for resource management. In 2022 the LMRWD oversaw a process to compare the efficiency of the model with the updated District rules. It was determined that the floodplain model needed to be updated, a process that is currently underway.



#### **Hennepin County Chloride Project**

Chloride pollution is a growing concern for water managers. A small amount of salt used for winter ice management can have a big impact, and it's now known that just 1 teaspoon of salt can permanently pollute 5 gallons of water. The LMRWD has worked with the Hennepin County Chloride Initiative, the Low Salt, No Salt Minnesota program to build community capacity that maintains winter safety while reducing salt use. Learn more about this ongoing issue and how you can help on the <u>LMRWD website</u>.



## Gully Inventory and Condition Assessment–Phase Three

With the Minnesota River as the focal point, LMRWD has spent multiple years examining issues of the river's complex natural system. A gully is a ravine that is formed by water moving across a bluff area, creating areas along the Minnesota River that are actively eroding and contributing more sediment to the river.

The LMRWD began the gully inventory and condition assessment in 2020, leading two initial phases to track gully conditions along the river. In 2023, Phase 3 of the project work was implemented to assess gullies deemed "high" and "very high" priority in the earlier phases. These sites are understood to pose a continued risk to river water quality and are being further investigated for restoration.

Each gully was quantitively ranked based on restoration need using factors such as erosion potential, proximity to natural resources, and the potential for site contamination. The next stage of the project will use 2023 fieldwork results and recommendations to inform restoration feasibility studies for four gullies that are contributing the most sediment to the Minnesota River. By compiling site data for more than 300 gullies, the LMRWD can actively manage and improve these sites over time.

\*This project received Watershed-based Implementation Funding from BWSR

## ÓNGOING PROGRAM WORK



## **Individual Permit Program**

The LMRWD operates an individual permit program for new development occurring within the watershed district. The regulation is not designed to add more permit requirements, but to perform specific checks related to LMRWDspecific interests such as steep slopes, high value resource areas (such as project areas near fens), and floodplain alteration. The LMRWD permit team works collaboratively with permittees to ensure a seamless process. To learn more about permitting, see page 31.



#### **Monitoring Program**

The LMRWD collaborates with local partners at soil and water conservation districts (SWCD) to obtain current monitoring data. The watershed district is home to many urban lakes, rivers and streams, calcareous fens, and trout waters. Water quality monitoring helps provide data and trends that inform management strategies and protection and improvement of valuable waterbodies. To learn more about monitoring in the LMRWD, see page 19.



## **Municipal Permit Program**

The LMRWD issues municipal permits to partner cities within the watershed district, which allows them to issue permits and manage actions as the primary permitting authority. In 2023, the LMRWD led a municipal permit program audit to ensure that city regulations are working in parallel with the LMRWD rules and standards. The results of the audits identified areas of excellence and opportunities for enhancements, while highlighting the existing working relationships of many partners (see page 32).



**Education and Outreach Program** 

An important component of our work is educating residents and businesses about the challenges faced and the opportunities to enjoy the rare resources that make the LMRWD so unique. The Education and Outreach (E&O) Program uses many outreach components, including cost-share grants, signage, media channels, and special events to engage the public and partners in resource protection. To learn more about E&O activities completed in 2023, see page 24.

# D. WORK PLAN AND BUDGET

The LMRWD continues its work on programs and projects defined in the Watershed Management Plan.

Administrative and Managerial Funds	2023 Cost
Administrative Services	\$250,000
This fund is used for staffing, conferences, coordination with stakeholders, nine-	
foot channel navigation, and advisory committee coordination.	
Program Funds	
Cost-Share Incentives and Water Quality Restoration Program	\$20,000
LMRWD will have funding available for community members to implement water	
resources projects and guide educational activities.	
Dredge Management	\$240,000
The LMRWD oversees the operations and management of the dredge	
management site on the Minnesota River.	
Education and Outreach Program	\$85,000
The LMRWD will continue to lead activities that engage and inform the community	
in watershed management.	
Fen Stewardship Program	\$75,000
The LMRWD is developing specific management strategies for continued	
protection and preservation of these valued resources.	
Gully Inventory and Assessment Program	\$90,500
The LMRWD leads ongoing inventory and assessment of more than 300 gullies	
throughout the watershed district.	
Monitoring Program	\$75,000
The monitoring program will continue to track progress toward water quality goals	
through a detailed data assessment.	
Permit Program	\$50,000
The permit program ensures new development complies with the watershed	
management plan and LMRWD rules.	
Water Resources Restoration Fund	\$100,000
The LMRWD provides project funds to partners completing work within the	
LMRWD with a shared benefit toward watershed management goals.	
Capital Improvement Project Funds	
Minnesota River Floodplain Modeling	\$75,000
The LMRWD determined that the hydrologic and hydraulic modeling commonly	
used to regulate development in the floodplain and evaluate Rule C permits is out	
of date. The initial capital investment of updating the model will be followed by	
annual updates.	
Spring Creek Site Stabilization	\$90,000
Three sites were studied for bank stabilization measures, with two advancing to	
the design stage. Vegetation management (e.g., removal of invasives, native	
plantings, etc.), will be explored with the property owners.	
Minnesota River Study Area 3 – Bluff Stabilization Project	\$133,830 📃
To address riverbank erosion, the LMRWD is leading a large-scale design and	
construction of stabilization practices for Area 3 project in Eden Prairie, MN. The	
project continued with the design, permitting, and funding and land acquisitions.	

# **E. PROGRESS ON GOALS**

The LMRWD has defined nine goals within its Watershed Management Plan. Each annual work plan includes programs and projects that are prioritized to advance progress on each of these goals.



Goal	Strategies	Short-Term Metric	Long-Term Metric	2023 Progress to Goal
Goal 1: Organizational Management	<ul> <li>and non-government organizations on issues affecting the District's resources.</li> <li>Provide public information services.</li> <li>Perform periodic assessments and program reviews.</li> </ul>	<ul> <li>✓ Completion of scheduled activities</li> <li>✓ Annual local government units (LGU) audits</li> <li>✓ Amount of dollars from other agencies and property owners</li> </ul>	<ul> <li>✓ Formation of a Minnesota River Basin Commission</li> <li>✓ Legislative funding support</li> </ul>	<ul> <li>Continued collaboration with partners on water and natural resources projects</li> <li>Hosted municipal/ LGU coordination meetings</li> <li>Managed Legislative funds for dredge material management</li> </ul>
Goal 2: Surface Water Management	<ul> <li>Provide strategic resource evaluation and management.</li> <li>Develop a High Value Resources Area overlay district.</li> <li>Create watershed management standards.</li> <li>Promote disconnected stormwater management and low-impact development.</li> <li>Develop a cost-share incentive program.</li> <li>Lead water quality restoration programs.</li> <li>Modify and continue the monitoring program.</li> <li>Complete detailed data assessments.</li> <li>Coordinate with other agencies and water quality programs.</li> <li>Develop steep slopes standard.</li> <li>Develop a vegetation management standard/plan.</li> </ul>	<ul> <li>✓ Number and types of projects completed as part of the cost-share incentive program and water quality restoration programs</li> <li>✓ Number of targeted studies and projects completed</li> </ul>	✓ Positive trends in water quality parameters identified for monitoring efforts	<ul> <li>✓ Continued surface water management programs</li> <li>✓ Continued monitoring program</li> <li>✓ Continued water quality cost- share incentive program</li> </ul>

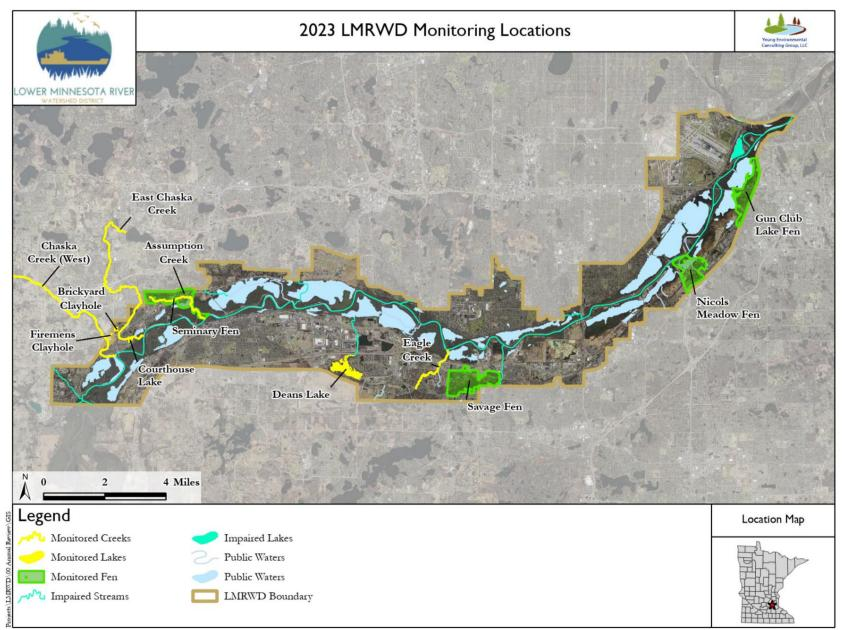
Goal	Strategies	Short-Term Metric	Long-Term Metric	2023 Progress to Goal
Goal 3: Groundwater Management	<ul> <li>Provide strategic resource evaluation and management.</li> <li>Modify and continue the monitoring program.</li> <li>Support wellhead protection efforts.</li> <li>Develop infiltration standard.</li> <li>Promote conservation and wise use of groundwater.</li> <li>Monitor groundwater.</li> <li>Perform regional modeling.</li> </ul>	✓ Number of targeted studies and projects completed	✓ Positive trends in water quality parameters identified for monitoring efforts	<ul> <li>✓ Continued monitoring lakes, streams, and fens</li> </ul>
Goal 4: Unique Natural Resources Management	<ul> <li>Provide strategic resource evaluation and management.</li> <li>Modify and continue the monitoring program.</li> <li>Acquire and manage data.</li> <li>Provide technical assistance.</li> <li>Provide educational opportunities.</li> <li>Develop a mechanism for identifying and acquiring high value conservation easements.</li> <li>Encourage wildlife connectivity projects that achieve multiple goals, such as water quality improvements and fen and steep slopes protection.</li> <li>Develop a vegetation management standard/plan.</li> </ul>	<ul> <li>✓ Number of targeted studies and projects completed</li> <li>✓ Development and completion of the Fen Stewardship Plan</li> <li>✓ Development of groundwater model for fen management</li> </ul>	<ul> <li>Number and acreage of unique natural resources protected, restored, or enhanced</li> <li>Acquisition of high valued easements</li> <li>Sustained protection of the fens and trout waters</li> </ul>	<ul> <li>✓ Drafted and adopted Fen Management Plans for five sites</li> <li>✓ Further studied gullies throughout the watershed district</li> <li>✓ Created website content to showcase recreational opportunities at natural resource sites</li> </ul>
Goal 5: Wetland Management	<ul> <li>Provide strategic resource evaluation/management.</li> <li>Develop a mechanism for identifying and acquiring high value conservation easements.</li> </ul>	<ul> <li>✓ Completion of scheduled activities</li> </ul>	<ul> <li>✓ Number and acreage of wetlands protected, restored, or enhanced</li> </ul>	<ul> <li>✓ Continued support to LGU partners regarding WCA</li> <li>✓ Drafted and adopted Fen Management Plans for five sites</li> </ul>

Goal	Strategies	Short-Term Metric	Long-Term Metric	2023 Progress to Goal
	<ul> <li>Delegate Wetland Conservation Act (WCA) to LGUs.</li> <li>Require LGUs to conduct wetland inventories and complete wetland management plans.</li> <li>Review WCA notices as received.</li> <li>Develop a wetland standard.</li> <li>Develop a vegetation management standard/plan.</li> </ul>			
Goal 6: Floodplain and Flood Management	<ul> <li>Develop floodplain and drainage alteration standard.</li> <li>Develop infiltration and peak flow standards.</li> <li>Manage localized flooding.</li> <li>Adopt infiltration and peak flow standards.</li> </ul>	<ul> <li>✓ Completion of scheduled activities</li> </ul>	<ul> <li>✓ Number of structures damaged and value of flood damages</li> <li>✓ Preservation of floodplain resources</li> </ul>	<ul> <li>✓ Completed the Lower Minnesota River Floodplain Model Feasibility Study</li> <li>✓ Began developing updated Minnesota River Floodplain Model</li> </ul>
Goal 7: Erosion and Sediment Control	<ul> <li>Develop watershed management standards.</li> <li>Develop steep slopes standard.</li> <li>Support the National Pollutant Discharge Elimination System (NPDES) general permit.</li> <li>Develop erosion and sediment control standard.</li> <li>Develop a vegetation management standard/plan.</li> <li>Provide streambank and mainstem erosion assessment.</li> <li>Continue gully erosion repair.</li> <li>Promote and encourage shoreland protection.</li> </ul>	<ul> <li>✓ Completion of scheduled activities</li> <li>✓ Reduction in streambank and ravine bank and slope failures</li> </ul>	<ul> <li>✓ Positive trends in water quality</li> <li>✓ Protection and preservation of Minnesota River Bluff</li> </ul>	<ul> <li>✓ Continued to manage steep slopes through the permit program and projects such as Area 3 Bank Stabilization</li> <li>✓ Finalized third gully inventory and condition assessment</li> <li>✓ Led work at Spring Creek sites in Carver, MN, to address bank erosion</li> </ul>

Goal	Strategies	Short-Term Metric	Long-Term Metric	2023 Progress to Goal
	• Develop a shoreline and streambank standard.			
Goal 8: Commercial and Recreational Navigation	<ul> <li>Promote safety education.</li> <li>Manage existing Cargill East River (MN – 14.2 RMP) dredge material site.</li> <li>Create a beneficial use plan for dredge materials.</li> <li>Develop a funding structure to ensure proper maintenance and improvement along the river.</li> </ul>	<ul> <li>✓ Completion of scheduled activities</li> <li>✓ Number of targeted studies and projects completed</li> </ul>	✓ Secure regular congressional and state Legislative funding for the Nine-Foot channel	<ul> <li>✓ Continued to manage dredged material at the Cargill East River site to maintain a Nine- Foot navigation channel</li> <li>✓ Explored options for sale of dredged materials.</li> </ul>
Goal 9: Public Education and Outreach	<ul> <li>Provide public information services.</li> <li>Provide educational opportunities.</li> <li>Promote safety education.</li> <li>Maintain Citizen Advisory Committee (CAC).</li> <li>Develop an outreach program.</li> <li>Engage volunteers.</li> <li>Provide opportunity for public input.</li> <li>Produce scientific studies and work products.</li> <li>Promote a variety of education programs.</li> <li>Use multiple outlets to distribute information.</li> </ul>	<ul> <li>✓ Number and types of sponsored events</li> <li>✓ Number of participants at events</li> <li>✓ Number of articles, press releases, and pamphlets developed and printed</li> <li>✓ Number of volunteers</li> </ul>	✓ Same as short-term metrics	<ul> <li>Attended local engagement events to promote awareness of the LMRWD</li> <li>Grew involvement in the educator mini-grant program, connecting teachers with resources</li> <li>Continued to maintain CAC</li> <li>Maintained website and social media presence</li> <li>Led public relations and media outreach to expand knowledge of the LMRWD work</li> <li>Developed custom signage to share resource information with the public</li> </ul>

# F. SUMMARY OF SIGNIFICANT TRENDS IN MONITORING DATA

The LMRWD continues to monitor data at locations across the watershed. Data is collected on creeks, lakes, and fens.



## **IMPAIRED WATERS**

Several streams, parts of streams, and lakes are listed in the Minnesota Pollution Control Agency's 2023 list of impaired waters. The impairments are being addressed with total maximum daily load (TMDL) plans that are designed to reduce or eliminate the impairments.

Waterbody	Affected Use	Pollutant or Stressor
Rivers		
Minnesota River	<ul> <li>Aquatic Recreation, Aquatic Life, Fish Consumption</li> </ul>	<ul> <li>Sediment, Nutrients, Fecal Coliform, Dissolved Oxygen, Mercury in Fish Tissue, Mercury in the Water Column, PCB in Fish Tissue</li> </ul>
Lakes		
Snelling Lake	Fish Consumption	• Mercury in Fish Tissue
Creeks		
Assumption Creek	Aquatic Life	Fish Bioassessments
Bluff Creek	<ul> <li>Aquatic Life</li> </ul>	<ul> <li>Sediment, Fish Bioassessments</li> </ul>
Carver Creek	<ul> <li>Aquatic Life, Aquatic Recreation</li> </ul>	<ul> <li>Sediment, Nutrients, Fecal Coliform, Fish Bioassessments, Benthic Macroinvertebrates Bioassessments</li> </ul>
Chaska Creek- East	<ul> <li>Aquatic Life, Aquatic Recreation</li> </ul>	<ul> <li>Sediment, Fecal Coliform, Chloride, Fish Bioassessments</li> </ul>
Chaska Creek- West	<ul> <li>Aquatic Recreation</li> </ul>	Fecal Coliform
Credit River	<ul> <li>Aquatic Life, Aquatic Recreation</li> </ul>	Chloride, E. coli, Fish     Bioassessments
Eagle Creek	Aquatic Recreation	• E. coli
Nine Mile Creek	Aquatic Life, Aquatic     Recreation	<ul> <li>Chloride, E. coli, Fish Bioassessments, Benthic Macroinvertebrates Bioassessments</li> </ul>
Purgatory Creek	Aquatic Life, Aquatic     Recreation	<ul> <li>E. coli, Benthic Macroinvertebrates Bioassessments</li> </ul>
Prior Lake Outlet Channel	Aquatic Life	<ul> <li>Fish Bioassessments, Benthic Macroinvertebrates Bioassessments</li> </ul>
Riley Creek	<ul> <li>Aquatic Life, Aquatic Recreation</li> </ul>	<ul> <li>Sediment, E. coli, Fish Bioassessments</li> </ul>
Sand Creek	<ul> <li>Aquatic Life, Aquatic Recreation</li> </ul>	<ul> <li>Chloride, Sediment, Nutrients, E. coli, Fish Bioassessments, Benthic Macroinvertebrates Bioassessments</li> </ul>
Spring Creek	<ul> <li>Aquatic Recreation</li> </ul>	Fecal Coliform

## **TRENDS AND IMPROVEMENTS**



**Trend analysis** is a technique applied to data collected over a defined time period to assess whether the quality or health of the resource assessed is getting better or worse. Trend analysis can also be applied to water level for assessing long-term groundwater supply for fens. Different organizations collect and report samples or data on behalf of the LMRWD. Each may use different methods to assess trends, but they are generally reported as being statistically significant or not based on a p-value. The p-value refers to the likelihood that the data

varies from our hypothesis, which is typically defined as "no change" in water quality or water level. If the p-value is less than 0.05, it is a scientifically accepted way of describing that the data pattern would be highly unlikely if there was no trend, which indicates significance. The trends discussed below were qualified using p-values to indicate their statistical significance.

## Water Resource Trends

Brickyard Lake is showing signs of improving water quality with decreased phosphorus concentrations; however, these trends were not statistically significant. While Courthouse Lake is seeing a long-term statistically significant trend of increasing phosphorus concentrations, all Clayhole Lakes (Courthouse, Brickyard, and Fireman's) are showing a statistically significant trend of improving water transparency.

East Chaska Creek showed a statistically significant trend of decreasing phosphorus concentrations in the last 10 years while West Chaska Creek shows a significant trend of decreasing nitrate concentrations for the same period. There are signs of improvement for East and West Chaska Creek with decreasing sediment transport but they are not statistically significant.

In 2023, **Eagle Creek** sediment concentrations were above the state standard. The slightly higher than average concentrations of sediment in the creek could be attributed to several factors, including localized erosion from increased streamflow. However, long-term trend analysis from 1989 showed that Eagle Creek had a significant trend of decreasing total phosphorus concentrations with no clear trend in sediment concentrations. The creek is also facing a challenge of increasing chloride concentrations. **Bluff Creek, Riley Creek, Purgatory Creek, East Chaska Creek, and West Chaska Creek** are also showing increasing chloride concentrations but have not reached an impairment status. Increasing chloride concentrations are a recognized concern across the entire <u>Twin Cities Metro Region</u>.

Assessing trends in **groundwater levels** associated with **fens** produced mixed results as the LMRWD works to restore and protect these wetland resources. Analysis indicates a statistically significant short-term (2016-2023) increase in groundwater levels for the Gun Club Lake Fen complex. A statistically significant decreasing trend in groundwater levels for the same period was observed in nearby Nichols Meadow Fen. Savage Fen had mixed trends in groundwater levels with the two deep wells having increased their observed levels over the last ten years, but all ten shallow wells show decreased water levels over a ten-year average. There were no noticeable trends in groundwater levels for Seminary Fen from 2016-2023, the period of record available. The groundwater level data from Savage and Seminary Fens were not tested for statistical significance.

Trend analysis improves as more water quality or water level data is collected, and the period of record to analyze for change becomes larger. LMRWD will continue to collaborate with its partners to collect valuable water monitoring data for the water resources within its boundaries. Accurate trends are essential to long-term planning of the management of water resources.

# G. ANNUAL COMMUNICATION

In addition to ongoing communication from the LMRWD to constituents through website updates and public meetings, the annual report serves as a formal communication tool. The annual report provides a snapshot of ongoing projects, goal progress, and dayto-day activities. Please join us in watershed management by visiting our website.







Please join us in watershed management: https://lowermnriverwd.org



## **LMRWD AT A GLANCE**

## PEOPLE

The District is managed by the Board of Managers with input from the Citizen Advisory Committee, Technical Advisory Committee, staff, and consultants. Learn more on pages 1-3.

## WATER QUALITY

The LMRWD carefully monitors water quality data to understand trends and mitigate impaired waters. Learn more on page 19.

## PROJECTS

The LMRWD completes projects to control erosion, manage stormwater, protect river corridors, and much more. Learn more on page 6.

## EDUCATION/ OUTREACH

The LMRWD oversees a robust education and outreach program to engage the public in unique resources and promote a community approach to water management. See page 24.

## **WORK PLAN**

A comprehensive work plan guides the LMRWD's day-to-day work. The work plan is based on the watershed management plan and its goals. See the 2023 work plan on page 13.

## REGULATORY

The LMRWD collaborates with neighboring cities on local water plans while overseeing a comprehensive regulatory program. Learn more about these efforts beginning on page 26.

## GOALS

The LMRWD goals focus on protecting unique natural resources in an area of the Twin Cities metro that continues to develop. Learn more about District goals and progress on page 14.

## **FINANCIAL**

The LMRWD is funded by contributing counties and other governmental resources and grants. To better understand the watershed budget and revenue, view the <u>Implementation Plan.</u>

## **EDUCATION AND OUTREACH**

The LMRWD leads a dynamic education and outreach program to work with the community. Here are a few of the tools used to reach out to stakeholders throughout the year.



## **Citizen Advisory Committee**

The LMRWD maintains an advisory committee of citizen volunteers who participate to raise awareness about the LMRWD while educating themselves and others about a wide range of water and natural resources topics and best practices. The CAC also creates outreach materials and in 2023, the group created a seasonal newsletter, a Minnesota River video, and a collection of chloride information.

In 2023, the CAC met monthly with topics and tours that included fishing the Minnesota River and wastewater treatment. The group has also been learning about salt reduction and best practices for pollinator gardens (shown left). The CAC also volunteers their time at community events where they can speak to the public directly.

Thank you to our wonderful volunteer CAC members!



Are you looking for a meaningful volunteer experience to work collaboratively on resource protection? Apply to participate in the LMRWD Citizen Advisory Committee.



## **Schools Engagement**

The LMRWD has expanded its impact with school-age students by providing a mini-grant program. The program provides up to 10 grants per school year, each up to \$500, to help cover the cost of materials and programming that focus on water resources. If you are an educator interested in the grants, learn more on <u>the website</u>.

In 2023, the LMRWD awarded grants to:

- 1. Nicollet Middle School Green Team (\$500)
- 2. Pilot Knob STEM Magnet School (\$300)
- 3. Chaska High School (\$500)
- 4. Redtail Ridge Elementary School (\$500)

The LMRWD also worked with Burnsville High School to develop curriculum for water sampling.

Thank you to the invested educators who participated!

## Sharing the LMRWD Story

In 2023, the LMRWD used many strategies to engage with the community within the watershed district as well as upstream and neighboring communities.





## **NEWS FEATURE**





## Website Updates

In 2023, the LMRWD updated its website to better serve the community. New content was developed to highlight volunteer opportunities, recreational activities throughout the LMRWD, and focus on all of the resources unique to the area. The website also improved the user experience for partners applying for permits and includes more interactive visuals. Check out the <u>updated</u> <u>website</u> and see what's new!

## Social Media

The LMRWD continued to maintain its presence on social media with frequent postings to Facebook, Instagram, and X. Popular topics include best practice, LMRWD news and events, and recreational guides.

Follow along to join the conversation by searching **"LowerMinn"** on your favorite channel.

## **Media Releases**

The LMRWD worked with local publications to share newsworthy stories and raise awareness about the District's work toward many large-scale goals. Press coverage was obtained to recognize the service of Manager Hartmann and the Board President Joseph Barisonzi authored a Star Tribune opinion piece outlining the need for a basinwide approach to improve the Minnesota River's health.

## Interpretive and Resource Signage

The LMRWD connects directly with audiences at resources of note through interpretive and resource signage. Not only do signs create awareness about high-value resources, they engage the public in protection through beautiful custom artwork and helpful, easy-to-understand reference facts. In 2023, signs were created for Courthouse and Quarry Lakes, Riley Creek, with several others in development.

## **Outreach Events**

The LMRWD expanded its participation in outreach events, exploring new ways to spread the mission and work of the organization. The Board led a special-purpose workshop in July 2023 to plan effective messaging. The CAC worked to plan and staff tables at a number of conservation-themed events.







Steps to Use Less Salt



Shovel

## **Local Tabling Events**

The CAC staffed events across the watershed to spark conversations on water quality and natural resources. In 2023, the LMRWD had a presence at the following events:

- 1. Everything Spring Expo: Eden Prairie
- 2. Arbor Day Walk & Green Fair: Eden Prairie
- 3. Burnsville Native Plant Market
- 4. Eagan Market Fest
- 5. Chaska Farmers Market
- 6. Bloomington Farmers Market
- 7. Buzz Fest: Bloomington

These events provide the opportunity to interact with residents one on one, sharing helpful resources such as handouts on cost-share grants and clean water practices. The LMRWD is excited to continue connecting to the public with future events following the success of 2023.

## **Upstream County Fair Events**

The supported the Friends of the Minnesota River Valley and the Izaak Walton League in attending ten county fairs in upstream communities of the Minnesota River. The goal of these events was to build relationships and a shared connection and ownership in protecting and enjoying the Minnesota River. The Izaak Walton League Green Crew youth employees staffed these important events.

## 2023 Salt Symposium Sponsorship

As part of ongoing efforts to raise awareness about chloride pollution, the LMRWD sponsored the 2023 Salt Symposium, held virtually on August 1-2. As a Bronze Level Sponsor, the LMRWD helped ensure the event, filled with local and international experts, was successfully executed. To learn more about the Salt Symposium and future events, <u>click here.</u>

## **Outreach Events (Continued)**









## Metro Children's Water Festival Sponsorship

The LMRWD continued its support for and participation in the Metro Children's Water Festival, a unique and vibrant event with tailored educational content for 4<sup>th</sup> grade students in the Twin Cities. The LMRWD provided more than \$1,500 in funding for six buses and sponsored an educational booth where Manager Lauren Salvato prepared a presentation to help educate students. Learn more about this great event on <u>their website</u>. Photo Credit: Metro Children's Water Festival.

#### **River Watch Program Sponsorship**

The LMRWD partnered with Friends of the Minnesota Valley by providing \$20,000 in funding for the River Watch Program. The program engages students who live in the Minnesota River Basin to maintain data collection equipment and collect water quality samples from areas throughout the river basin. The program achieves a winwin by obtaining more up-to-date monitoring data and inspiring the next generation of science leaders. Learn more about River Watch<u>online</u>. Photo Credit: Friends of the Minnesota Valley.

## **Texas A&M Public Relations Project**

A group of students at Texas A&M University studied the Lower Minnesota River Watershed as part of a project to create a public relations campaign. The group used data from the LMRWD to create a public engagement plan to increase awareness about the Minnesota River. The final recommendations included target audiences, barriers to success, campaign strategies, and draft content.

#### Scott County Water Education Partnership

The LMRWD supports Scott County as they bring conservation to the classroom within the watershed district. The Scott Soil and Water Conservation District offers educational programming and brings free classroom visits to all schools within the County. Learn more about their program at: <u>scottswcd.org/education</u>




## **Cost–Share Incentive and Water Quality Restoration Grant Program**

The LMRWD provides a program for residents, businesses, neighborhoods, and communities to apply for matching funds for projects intended to improve water quality and provide public education. This program requires a 50% match. Projects completed or awarded in 2023 included:

- Appletree Condominiums, Bloomington, MN: Completed slope stabilization (\$7,500)
- Neighbors Nurturing Nature Project, Bloomington, MN: Completing habitat improvement (\$7,445)
- DaGiau Family, Bloomington, MN: Completing a rain garden (\$2,500)
- Cartwright Family, Bloomington, MN: Completed a rain garden (\$2,500)
- Scarborough Townhomes, Bloomington, MN: Led a pond surround restoration (\$7,500)
- Boykin Family, Carver, MN: Completing a rain garden (\$1,390)

To learn more about cost-share opportunities and apply, visit the LMRWD website.



# H. SOLICITATION FOR CONSULTANT PROPOSALS

In accordance with MN Statute 103B.227 Subd. 5. "a watershed management organization shall at least every two years solicit interest proposals for legal, professional, or technical consultant services before retaining the services of an attorney or consultant or extending an annual services agreement".

In 2023, the LMRWD was in the middle of the two-year solicitation period and did not advertise a request for proposals.

## **Consultant Pool**

The LMRWD continues to work with an engineering pool who provide professional services. These companies include Barr Engineering Company, Bolton & Menk, Inc, EOR Inc., ISG Inc., Windsor Engineers, WSB, Ultieg Engineers, HR Green, and IMO Consulting Group.





**Consultant Opportunities are advertised at:** https://lowermnriverwd.org/news/requests-proposals



# I. LOCAL WATER PLAN ADOPTION

#### MENDOTA

In April 2010, water management is contained in Mendota's Comprehensive Plan.

#### SAVAGE

2010

2011

2013

2015

2017

2018

2019

2020

In June 2011, the City began updating its Local Surface Water Management Plan.

#### LILYDALE

Lilydale's Dec. 2013 plan adopted a resolution in 2018, conditionally approving the Local Surface Water Management Plan.

#### **MSP & FLYING CLOUD AIRPORTS**

In May 2015, both airports revised their stormwater pollution prevention plans (SWPPPs).

#### BURNSVILLE

In November 2017, Burnsville adopted its Local Surface Water Management Plan.

#### **CHANHASSEN**

In January 2018, Chanhassen adopted its Local Surface Water Management Plan.

#### BLOOMINGTON

In June 2018, Bloomington adopted its Local Surface Water Management Plan.

#### **MENDOTA HEIGHTS**

In July 2018, Mendota Heights adopted its Local Surface Water Management Plan.

#### **CHASKA**

In November 2018, Chaska adopted its Local Surface Water Management Plan.

#### CARVER

In December 2018, Carver adopted its Local Surface Water Management Plan.

#### EAGAN

In January 2019, Eagan adopted its Local Surface Water Management Plan.

#### SHAKOPEE

In November 2019, Shakopee adopted its Local Surface Water Management Plan.

#### EDEN PRAIRIE

In December 2020, Eden Prairie adopted its Local Surface Water Management Plan.

In 2023, the LMRWD adopted revisions to the surface water management plans for the cities of Lilydale and Chaska.

The timeline to the left shows local water plan adoption over the last decade of water management and collaboration.



# J. STATUS OF LOCALLY ADOPTED ORDINANCES

The LMRWD first adopted rules in 2020, which were amended in October 2022. Local governments that wish to obtain a municipal permit must highlight how they intend to implement and enforce rules through official controls (i.e. ordinances). In 2022, municipal permits were approved for six local government units (LGU) within the watershed district with one conditional approval. In 2023, the City of Burnsville moved from conditional approval to full approval, with the stipulation that they do not have permitting authority in the floodplain.

In 2023, the LMRWD adopted the City of Lilydale's updated Surface Water Management Plan. The City of Lilydale also adopted a revised ordinance for stormwater management and illicit discharges.

Municipal permit holders are shown below, with ongoing coordination planned for 2023 with communities not listed. We appreciate our collaboration with our local partners to strengthen our watershed's protection of natural resources.

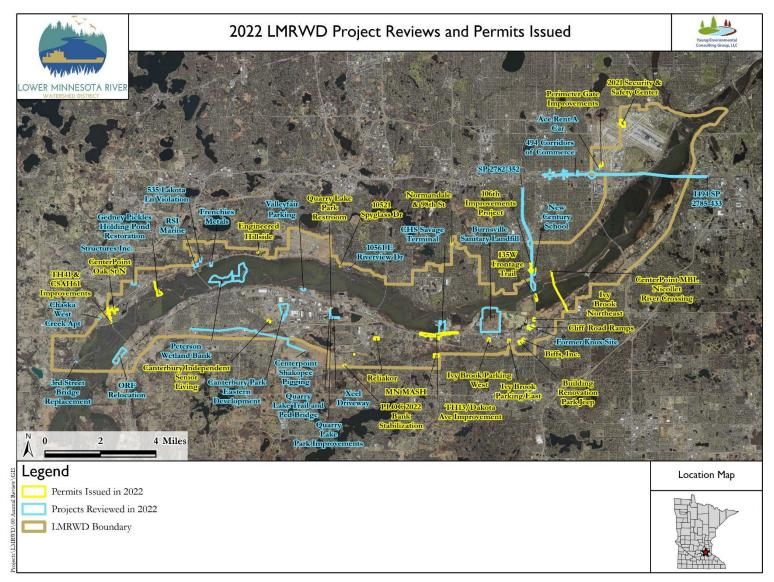
Date	City	Ordinance	Status
2020	City of Eagan	Municipal LGU Permit	Approved
2020	City of Mendota Heights	Municipal LGU Permit	Approved
2020	City of Bloomington	Municipal LGU Permit	Approved, does not include permitting authority for Rule C – Floodplain and Drainage Alteration
2021	City of Carver	Municipal LGU Permit	Approved, does not include permitting authority for Rule C – Floodplain and Drainage Alteration
2021	City of Shakopee	Municipal LGU Permit	Approved, does not include permitting authority for Rule C – Floodplain and Drainage Alteration
2022- 2023	City of Burnsville	Municipal LGU Permit	Conditionally Approved (2022), Approved, does not include permitting authority for Rule C – Floodplain and Drainage Alteration (2023)
2023	City of Lilydale	Municipal LGU Permit	Approved





# K. SUMMARY OF PERMITS/VARIANCES

The LMRWD continues to oversee a permitting program to ensure that new development in the community complies with watershed district rules. In 2022, the District reviewed and approved 22 permits and led an inspection program to oversee projects as needed. No variances were issued.







LOWER MINNESOTA RIVER WATERSHED DISTRICT

# lowermnriverwd.org